

Oxford Regatta Log Canoes

August 10-11, 2019



Tred Avon YachtClub/Chesapeake Bay Yacht Club Oxford, MD

SAILING INSTRUCTIONS

1 RULES

- 1.1 The regatta will be governed by the rules as defined in *The Racing Rules of Sailing*, 2017 2020 (RRS) and the rules of the Chesapeake Bay Log Sailing Canoe Association (CBLSCA).
- 1.2 In the event of a conflict between the *Notice of Race* and the *Sailing Instructions*, the *Sailing Instructions* take precedence. This changes RRS 63.7.

2 NOTICES TO COMPETITORS

- 2.1 Notices to competitors will be posted on the official bulletin board located in the first floor lobby of the Tred Avon Yacht Club (TAYC).
- 2.2 On the water, the Race Committee (RC) intends to monitor and, if necessary, communicate with competitors via VHF channel 18a.

3 CHANGES TO SAILING INSTRUCTIONS

- 3.1 Any change to the Sailing Instructions will be posted no later than 2000 the day prior to the race.
- 3.2 No changes to the Sailing Instructions may be made at the Competitors' Meeting unless all competitors are notified.

4 SIGNALS MADE ASHORE

- 4.1 Signals made ashore will be displayed from the signal mast on TAYC's upper deck.
- 4.2 When flag "AP" is displayed ashore, "1 minute" is replaced with "not less than 60 minutes" in Race Signal AP.

5 SCHEDULE OF RACES

- 5.1 A competitorsmeeting will be held on the main floating dock at TAYC at 0900 on Saturday, August 10.
- 5.2 There are three races scheduled, two on Saturday and one on Sunday.
- 5.3 The warning signal for the first race both days will be 1030.
- 5.4 The warning signal for the second race on Saturday will be 1430.
- 5.5 No race shall start after 1500 on Saturday or 1330 on Sunday.

6 RACING AREA

6.1 The racing area will be in the Tred Avon River between Choptank River Light and the mouth of Plaindealing Creek.

7 THE COURSES

7.1 Letters designating the course (see page 5) will be displayed on the starboard side of the Race Committee Signal boat prior to the warning signal.

- 7.2 If a windward-leeward or triangle course is selected, a letter will be displayed corresponding to the attached course diagrams. The course letter will be followed by a numeral indicating the number of windward legs to be sailed, which number may be different than the diagram example. Red letters indicate marks to be left to port, green or black letters indicate marks to be left to starboard.
- 7.3 If the selected course is comprised of random marks, the course will be designated by letters displayed in the sequence the marks are to be passed. Red letters indicate marks are to be left to port, green or black letters indicate marks are to be left to starboard. A numeral following the sequence indicates the number of times the course is to be sailed.
- 7.4 Courses may be shortened by the race committee at any mark.
- 7.5 A boat may not pass through the start/finish line of any other fleet. A boat infringing this rule cannot exonerate herself and will be disqualified.

8 MARKS

- 8.1 The start and finish marks will be inflatable orange Club cylindrical marks.
- 8.2 Other marks are either inflatable orange Club cylinders or government marks as follows:
 - A. Club start/finish mark
 - B. Club mark near Benoni Pt. Light "G1"
 - C. Club mark near Bachelor's Pt.
 - F. Club mark near entrance to Foxhole Creek
 - N. Government Mark "R2" off TAYC
 - L. Choptank River light
 - P. Government Mark "R4" off Peck's Point
 - S. Club mark near Pier St.
 - X. Club mark near entrance to Tar and Plaindealing Creeks

9 THE START

9.1 Signals shall be made at five-minute intervals (10 minute sequence). Times shall be taken from the visual signals; the failure of a sound signal shall be disregarded. Signals shall be as follows:

Warning signal – yellow shape and sound

Preparatory signal – blue shape and sound

Starting signal – red shape and sound

This changes RRS 26.

- 9.2 The starting line will be between an orange flag on the RC signal boat and an orange cylinder to port marking the other end.
- 9.3 A race committee starting or finishing boat may set a stand-off buoy, which buoy, the line attaching it to the race committee boat and the race committee boat are all part of the starting or finishing mark.
- 9.4 A boat crossing the starting line later than 10 minutes after her staring signal will be scored "DNS" without a hearing. This changes RRS A4 and A5.
- 9.5 The race committee will attempt to hail OCS boats on VHF channel 18a, but the failure to hail, the hail of some but not all OCS boats, the order in which hailed or untimely hailing of boats shall not be grounds for redress. This changes RRS 62.1(a).

10 CHANGE OF THE NEXT LEG OF THE COURSE

10.1 A change of the next leg of the course will be accomplished in accordance with RRS 33.

10.2 In the event of a course change, a mark boat will attempt to be in the proximity of the next mark to be rounded. Failure of the mark boat to be on station or to display a flag will not be grounds for redress.

11 THE FINISH

11.1 The finishing line will be between an orange flag on the race committee finishing boat and the course side of the nearby mark.

12 PENALTY SYSTEM

12.1 RRS 44 is changed to "one turn" wherever the phrase "two turns" occurs.

13 TIME LIMITS

- 13.1 The time limit for the first boat to finish will be 2 ½ hours if two races are scheduled for the day, 3 hours if one race is scheduled.
- 13.2 Boats must finish within 45 minutes of the first boat or be scored "DNF" without a hearing. This changes RRS 35, A4 and A5.

14 PROTEST AND REQUESTS FOR REDRESS

- 14.1 The protesting yacht must satisfy the requirements of RRS 61.1a.
- 14.2 A written protest or request for redress must be filed with the PRO or member of the Protest Committee within one hour after the Race Committee signal boat returns to the dock.Docking time will be posted on the official bulletin board. Protest forms are available in the clubhouse.
- 14.3 The time and location of protest hearings will be posted on the official bulletin board.

15 SCORING

- 15.1 RRS Appendix A4, Low Point System, will apply.
- 15.2 One race must be completed to constitute the series.
- 15.3 No race score may be discarded.

16 SAFETY REGULATIONS

16.1 A boat that retires or leaves the racing area between races shall notify the race committee at the first reasonable opportunity by hail or on channel 18a.

17 PRIZES

- 17.1 Trophies will be awarded as stated in the NOR.
- 17.2 Perpetual trophies may also be awarded:

Cutty Sark Trophy: Winner of Sat. morning's race

Commodore's Bowl: Winner of Sat. afternoon's race.

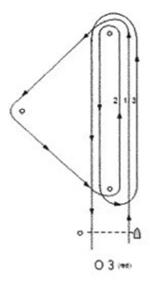
Judge John C. North Trophy: For best combined score in Sat.'s two races.

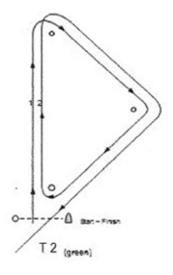
Captain Buck Richardson Trophy: Winner of Sunday's race.

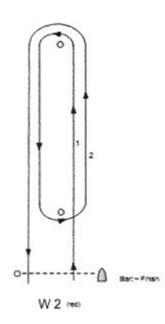
<u>Douglas Hanks Memorial Trophy</u>: Winner of the three race Oxford Regatta.

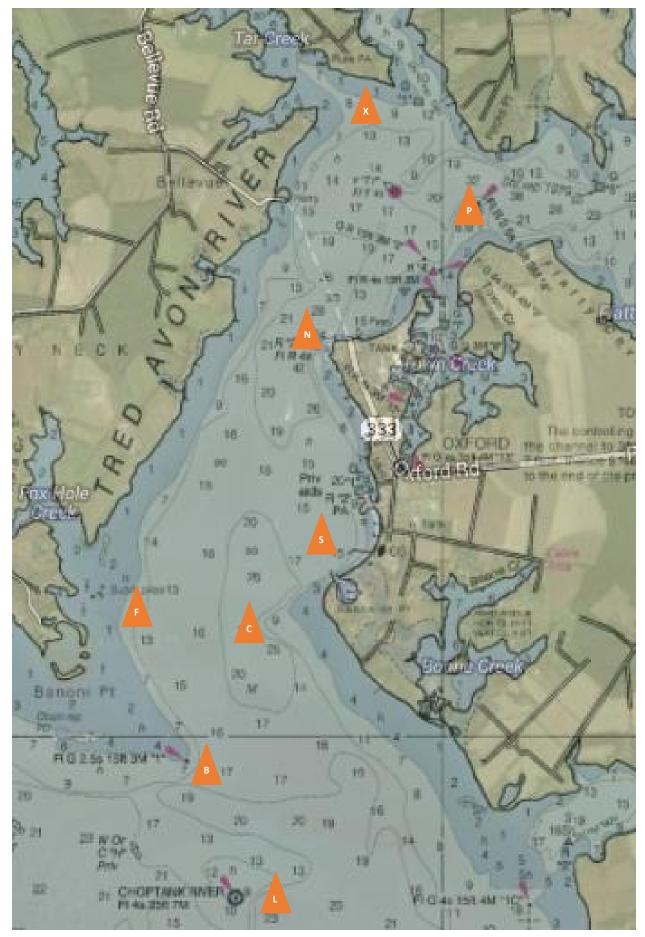
18 DISCLAIMER OF LIABILITY

18.1 Competitors participate in the regatta entirely at their own risk. See RRS 4, Decision to Race. The organizing authority will not accept any liability for material damage or personal injury or death sustained in conjunction with or prior to, during, or after the regatta.









Page 5 of 6

MARKS

Orange Club marks are 6' tall inflatable cylinders, a 4' "pin" may be substituted to establish an end of the starting or finishing line.

- A Club start / finish mark
- B Club mark near Benoni Pt Light "1"
- C Club mark near Bachelors Pt
- F Club mark near Fox Hole Creek
- N Government Mark "2" off TAYC
- L Choptank River Lighthouse
- P Government Mark "4" Peck's Point
- S Club mark near Pier Street
- X Club mark near Tar & Plaindealing Crk

| Approximate Distances | | |
|-----------------------|----------------------|------|
| N - X | R-2 to Tar Crk | 0.85 |
| N - P | R-2 to R-4 | 0.90 |
| N - F | R-2 to Fox Hole | 1.15 |
| N - B | R-2 to G-1 | 1.77 |
| N - L | R-2 to CR Light | 2.27 |
| N - C | R-2 to Bach Pt | |
| N - S | R-2 to Pier St | 0.80 |
| F - B | Fox Hole to G-1 | |
| F-L | Fox Hole to CR Light | |
| F-S | Fox Hole to Pier St | 0.70 |
| F-B | Fox Hole to Tar Crk | |
| F - C | Fox Hole to Bach Pt | |
| X - P | Tar Crk to R-4 | |
| B-L | G-1 to CR Light | 0.58 |
| B - C | G-1 to Bach Pt | |
| B - X | G-1 to Tar Crk | |
| C - S | Bach Pt to Pier St | |