

Waikiki Yacht Club

1599 Ala Moana Blvd Honolulu, Hawaii, 96814 808.995.4405 | regatta @waikikiyachtclub.com

Sailing Instructions D.J.JOHNSON AROUND OAHU REGATTA

May 25th, 26th & 27th, 2019

1. RULES:

- 1.1. The regatta will be governed by the rules as defined in the Racing Rules of Sailing (RRS), the prescriptions of US SAILING, pertinent Class/Fleet Rules, by the Waikiki Yacht Club Standing Sailing Instructions, the Notice of Race and these Sailing Instructions.
- 1.2. The RRS are changed as follows:
 - 1.2.1. Rule 52 The use of powered winches is authorized.
 - 1.2.2. Rule 49 does not apply to Multihulls.
 - 1.2.3.6.4 Redress: RRS 60, 63.2, 63.4, US Sailing Prescriptions to RRS 60 (Participation Committee composition) are deleted.
 - 1.2.4. Rule 55 does not apply for spinnaker stopping materials only. It still applies to trash.
- 1.3. While racing, each competitor will make their position available to the Race Committee via RaceQs app. Competitors are prohibited from tracking one another while racing via RaceQs app.
- 2. **NOTICES TO COMPETITORS:** Notices to competitors will be posted on the official notice board located in the WYC on the regatta board for the first day, on the KYC bulletin board for the second day and available from the Race Committee boat for the third day.
- 3. **CHANGES TO THE SAILING INSTRUCTIONS:** Any change to the sailing instructions will be posted before 0900 on the day it will take effect. Except on the third day, they will be passed out from the race committee boat.
- 4. **SIGNALS MADE ASHORE:** Signals made ashore will be displayed from the WYC flagpole for day one, the KYC flagpole for day two and all signals will be made from the race committee boat on day three.

5. SCHEDULE OF RACING:

See appendix A for Saturday, May 25th, 2019.

See appendix B for Sunday, May 26th, 2019

See appendix C for Monday, May 27th, 2019

6. PROTESTS AND REQUESTS FOR REDRESS

- 6.1 Protest forms are available at WYC. Protests and requests for redress or reopening shall be delivered there or via email to rc-sail@waikikiyachtclub.com within two hours of last boat's completion.
- 6.2 Protests will be heard in approximately the order received as soon as possible.
- 6.3 Protests on incidents occurring on Day 2 will be heard immediately after the Day 3 race.
- 6.4 Protest notices will be posted within 30 minutes of the protest time limit to inform competitors where and when there is a hearing in which they are parties or are named as witnesses.

7. REQUIREMENTS FROM DNLR:

- 7.1 Our permit does not authorize the use of any beach parks or facilities, please contact city parks at 768-3440 or appropriate agencies.
- 7.2 All boats shall follow all navigational rules at all times while in the ocean waters.
- 7.3 Each boat operator shall have passed the boater safety education class and have their boater safety education card on them during the use of the motorized vessels.
- 7.4 Participants shall take all precautions during the event and be aware that there are multiple events occurring on the same days throughout Oahu ocean waters.

8. FURTHER INFORMATION;

Gary Evoniuk 919 599 3111 or <u>rc-sail@waikikiyachtclub.com</u> Sean Doyle 808 389 6435 or <u>seanpdoyle@gmail.com</u>

APPENDIX A May 25, 2019 Day 1

Racing Area: The racing area will be off the leeward and windward shores of Oahu

The Course: The course will be Start – DH to port – Finish. Boats shall pass all islands to seaward, except Moku Manu, which may be passed on either side. Approx. 27 NM.

Signals: Class Flags as described below will be displayed for each classes Warning Signal.

PH A & B	Black with #1
PH X	Pink with X
Multihulls	Blue with M

Cruising Light Green with C

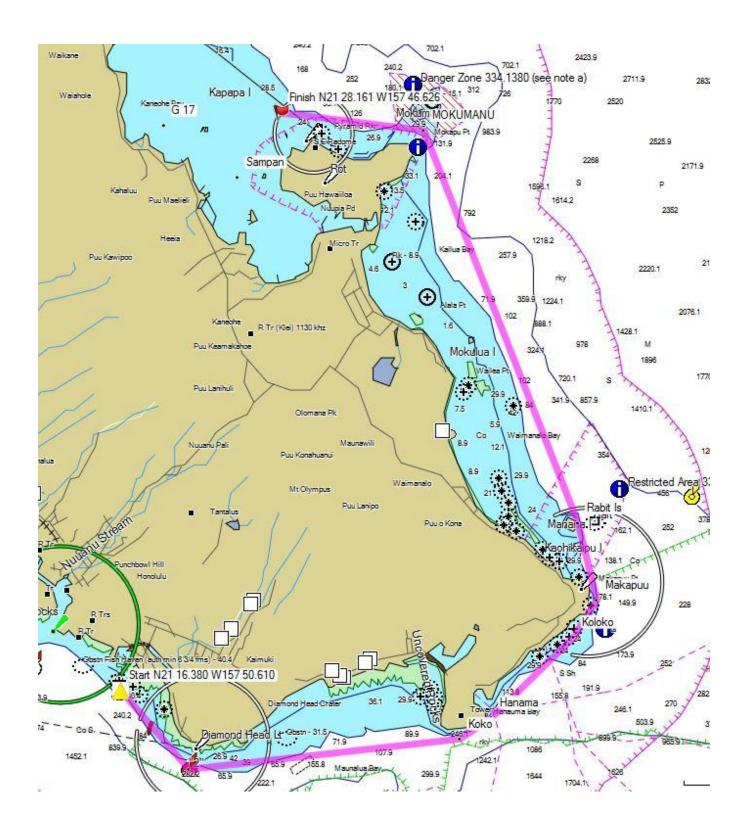
The Start: The start will be located approx. ¼ mile southeast of the Ala Wai Harbor Entrance. The Starting Line will be between two yellow inflatable buoys. A boat shall not start later than 10 minutes after her starting signal.

<u>Class</u>	<u>Warning</u>	<u>Start</u>
PH A, B & X	0955	1000
Multihulls & Cruising	1005	1010

The Finish: The finish is at Kaneohe Bay Sampan channel entrance. The finish line is between the Sampan Channel entrance buoy R2 and a point 100 yards seaward of R2 when R2 is at a bearing of 135 degrees. If Race Committee Boat is on station in the Sampan Channel, boats may communicate on **VHF Channel 68** to verify their finish times. If Race Committee Boat is not on station boats shall finish and report their finish times (name of boat, HST time of day of finish in HH:MM:SS) to the Race Committee via text to Gary Evoniuk at (919) 599-3111 within one hour of finishing.

Safety: Any boat that starts but returns to Waikiki rather than finishing at KYC should contact Race Committee by VHF Channel 68 or by phone at (919) 599-3111.

Entering into Kaneohe Bay and Mooring: Boats with a draft over 7 ft. should use the Main Ship Channel to enter Kaneohe Bay. Contact Ike Eichelberger regarding mooring at Kaneohe Yacht Club at least one week prior (808 542 1982).



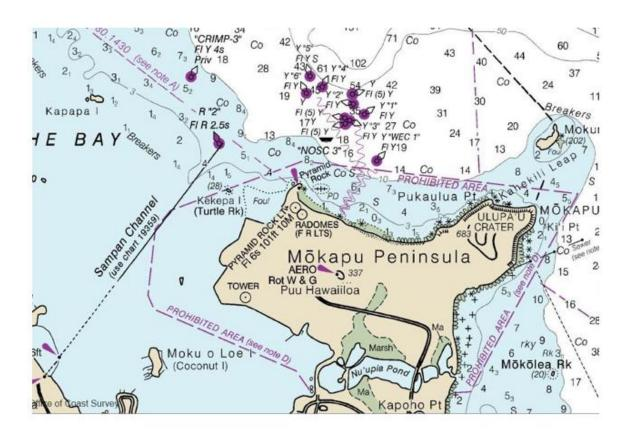
Note: NOAA Chart 19359, found at: http://www.charts.noaa.gov/OnLineViewer/19359.shtml

NOAA Chart 19359 12th Ed., Jul. 2007. Last Correction: 08/25/2016. Cleared through: LNM: 0717 (2/14/2017, NM: 0817 (2/25/2017)



Note: NOAA Chart 193579, found at: http://www.charts.noaa.gov/OnLineViewer/19357.shtml

NOAA Chart 19357 25th Ed., Mar. 2013. Last Correction 1/11/2017. Cleared through: LNM: 0717 (2/14/2017, NM: 0817 (2/25/2017)



APPENDIX B May 26, 2019 Day 2

Racing Area: The racing area will be off the windward and north shores of Oahu.

The Course: The course will be: Start – Mark X to port - Exit Kaneohe Bay via the Main Ship Channel - Finish at entrance to Haleiwa Harbor – Approx. 33 NM.

Marks: Mark X will be an inflatable buoy set approximately ½ mile windward of the start line.

Signals: Class Flags as described below will be displayed for each class's Warning Signal.

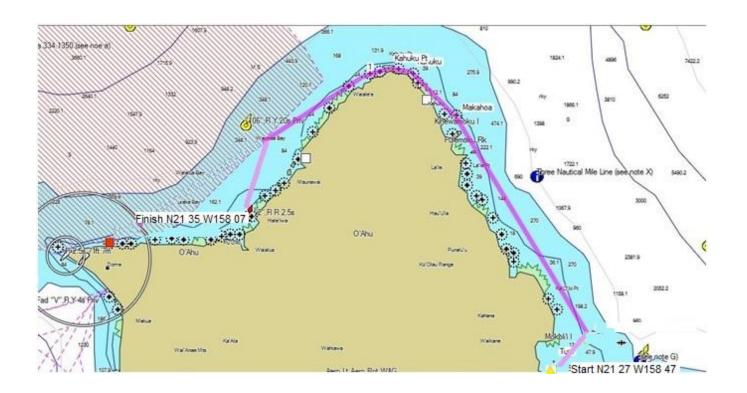
PH A & B	Green or Black with #1
PH X	Yellow or Pink with X
Multihulls	Blue or Blue with M
Cruising	Light Green with C

The Start: The starting line will be between an orange floating pylon and flag and the staff of an orange flag on the Race Committee Boat located inside the primary racing area of Kaneohe Bay near Mokapu and Coconut Island A boat shall not start later than 10 minutes after her starting signal.

<u>Class</u>	<u>Warning</u>	<u>Start</u>
PH A, B & X	0855	0900
Multihulls & Cruising	0905	0910

The Finish: The finish is at the entrance to Haleiwa Harbor. The finish line is between Haleiwa Harbor buoy R2 and a point 100 yards seaward of R2 when R2 is at a bearing of 135 degrees. If Race Committee Boat is on station, boats may communicate on **VHF Channel 68** to verify their finish times. If Race Committee Boat is not on station boats shall finish and report their finish times (name of boat, HST time of day of finish in HH:MM:SS) to the Race Committee via text to Gary Evoniuk at (919) 599-3111 within one hour of finishing.

MOORING: Contact Sean Doyle to assist in arranging mooring at Haleiwa, Wainae or Pokai. It is each entrant's responsibility to secure mooring for the second day. Mooring applications can be filed at any of the state harbors. Required documents include but are not limited to: vessel registration, vessel proof of insurance and photo identification.



APPENDIX C May 27, 2019 Day 3

Racing Area: The racing area will be off the leeward shore of Oahu.

The Course: The course will be Start - BP buoys 1 & 2 to port – Pearl Harbor buoys 1 & 2 to

port – HH to port – Finish at Ala Wai Channel entrance. Approx. 19 NM

Areas That Are Obstructions: Note the Prohibited area as indicated on attachment 1.

Signals: Class Flags as described below will be displayed for each class's warning signal.

PH A & B Black with #1
PH X Pink with X
Multihulls Blue with M

Cruising Light Green with C

The Start: The Starting Line will be between a yellow inflatable buoy and the staff of an orange flag on the Race Committee Boat. It will be located to seaward of Kahe Power Plant. A boat shall not start later than 10 minutes after her starting signal.

Class	<u>Warning</u>	<u>Start</u>
PH A, B & X	1155	1200
Multihulls & Cruising	1205	1210

The finish: The finish is at Ala Wai channel entrance. The finish line is between Ala Wai Channel entrance buoys G1 and R2 with R2 to starboard. If Race Committee Boat is on station in the Ala Wai Channel, boats may communicate on **VHF Channel 68** to verify their finish times. If Race Committee Boat is not on station boats shall finish and report their finish times (name of boat, HST time of day of finish in HH:MM:SS) to the Race Committee via text to Gary Evoniuk at (919) 599-3111 within one hour of finishing.

Prizes: Prizes will be awarded at approximately 1800 at WYC.

Attachment 1 - Prohibited Area

