Lake Norman Keelboat Council







Lakewide Sailing Instructions

2017 - 2020

These Sailing Instructions are available for Keelboat Racing Events conducted by the:

Lake Norman Keelboat Council
Lake Norman Yacht Club
Outrigger Yacht Club
&
Peninsula Yacht Club

Purpose

The Lake Norman Keelboat Council (LNKC) is a federation of Lake Norman Yacht Club (LNYC), Outrigger Yacht Club (OYC) and Peninsula Yacht Club (PYC), hereinafter referred to as the "Clubs" or a "Club".

These Lakewide Sailing Instructions (LSI) are developed by the LNKC and required for use in any LNKC or "Lakewide" event. LNKC events and those designated as Lakewide are exclusive to qualifying members of the Clubs. The LSI are available for use in any other Club event.

The LSI may be amended at any time by a majority vote of the Council and must be reviewed for revision in Olympic years when the Racing Rules of Sailing (RRS) are updated. Permanent Mark (as defined in Section 8) coordinates and the Mark Distances Chart may be amended as necessary.

NOTE:

Changes and additions since the 2013-2016 version are noted thusly: \rightarrow

TABLE OF CONTENTS

Section		Page
1	RULES	1
2	ELIGIBILITY/RATINGS	1
3	SCORING	1
4	SAIL NUMBERS	1
5	NOTICES TO COMPETITORS	1
6	SIGNALS MADE ASHORE	2
7	THE COURSE	2
8	COURSE MARKS	3
9	REPORTING TO THE COMMITTEE BOAT	3
10	THE START AND STARTING LINE	4
11	SHORTENED COURSE	4
12	THE FINISH	4
13	ASSIGNED FINISH	5
14	PROTESTS	5
15	SAFETY	5
16	CHANGES TO THE LSI	5
	Mark Distance Chart	6
	Mark Coordinates	6
	RRS 26 - Starting Races	6
	Mark Map	7
	International Code Flags/Race Signals	8

1. RULES

All LNKC and Lakewide events will be governed by the Racing Rules of Sailing (RRS) and the Prescriptions of the U.S. Sailing Association, these LSI and the Notice of Race and Sailing Instructions for each event. The LNKC Standard Sail and Equipment Specifications will apply. The RRS may be found at http://www.sailing.org/tools/documents/WorldSailingRRS20172020-[20946].pdf.

2. ELIGIBILITY / RATINGS

- 2.1 A competitor must be a member in good standing of a Club at a level granting him/her rights to enter a boat in a LNKC or Lakewide event.
- 2.2 A boat must have a current Lake Norman PHRF Rating Certificate assigned by the LNKC Board of Handicappers. If a boat cannot obtain one in time to enter an event or will most probably only compete in that one event, it may be assigned a single event rating by at least two members of the Board of Handicappers representing at least two Clubs.
- <u>2.3</u> While racing, a boat must have someone on board who meets the requirements for registration.
- 2.4 Registration for Open events is available to anyone who is "a member of a club or other organization affiliated to a World Sailing member national authority", per RRS 75.1. If the event uses the LSI and/or Permanent Marks, competitors not already meeting this requirement must obtain a free online membership in the Scuttlebutt Sailing Club, at www.sailingscuttlebutt.com, recognized by US Sailing for just such circumstances.
- <u>2.5</u> Registration will not be accepted and a boat will not race unless all eligibility requirements are met.

3. SCORING

All LNKC and Lakewide events will be scored using the PHRF Handicap System as administered locally by the LNKC Board of Handicappers.

4. SAIL NUMBERS

Boats without sail numbers on mainsails, headsails exceeding 130%, or spinnakers, or using a headsail displaying numbers different from those on their mainsail, forfeit all rights for redress from the Race Committee (RC) in the event their finish is not recorded properly.

5. NOTICES TO COMPETITORS & CHANGES TO SAILING INSTRUCTIONS

- 5.1 Notices to competitors and changes to Sailing Instructions shall be posted on the Club's official bulletin board located as follows:
 - LNYC Located downstairs at the Race Management Center.
 - OYC Located on the OYC website at www.outriggeryachtclub.org or as prescribed in the Notice of Race.
 - PYC Located downstairs at the clubhouse.
 - LNKC That of the host Club.

- 5.2 Responsibility for checking the official bulletin board rests with the competitors.
- 5.3 RC may broadcast information to competitors on the water via VHF channel 69.

6. SIGNALS MADE ASHORE

<u>6.1</u> Signals made ashore will be displayed as follows:

<u>LNYC</u> - From the flag mast at the clubhouse.

OYC - From the mast or a staff on the Committee Boat (CB) or as prescribed in the Notice of Race.

PYC - From the flag mast at the clubhouse.

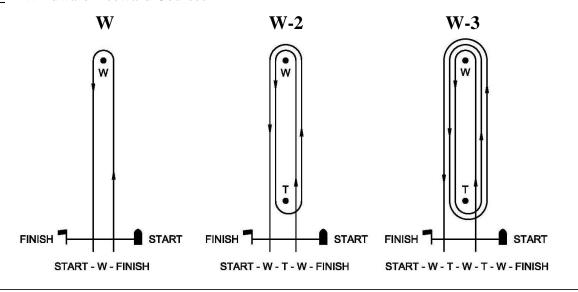
LNKC - As prescribed above for the host Club.

6.2 Postponement Ashore: In the event of postponement ashore, the RC will postpone the scheduled starts in accordance with Rule 27.3 no later than 30 minutes prior to the first scheduled warning signal. Code Flag AP (Answering Pennant) with two (2) sound signals means racing is postponed. The lowering of Flag AP accompanied by one sound signal means that boats should report to the starting area.

7. THE COURSE

- 7.1 The international code flags designating the course to be sailed using the marks described in Section 8 shall be flown from the mast or a staff on the CB.
- <u>7.2</u> Course flags will be read from top to bottom.
- 7.3 If the Sailing Instructions for the event outline one start for all fleets, RC may provide separate courses for Spinnaker vs. Non-spinnaker by signaling the Spinnaker course under Flag 1 and the Non-Spinnaker course under Flag 2 on distinct flagstaffs.
- 7.4 If marks are to be rounded more than once before finishing, a numerical flag displayed beneath the course flags signifies the number of times to round each. If a Weather Mark (W) is employed, it will not be re-rounded. Examples: W-B-X-2 = W-B-X-B-X-finish / R-Y-2 = R-Y-R-Y-finish.
- 7.5 All course marks shall be left to port.
- 7.6 All channel markers shall be passed on the channel side except when rounding Mark G where Channel Marker 10 shall be considered a part of the mark.
- 7.7 The number of times to round a mark in any course denoted as "Mark-P-number" will be signaled by a numerical flag. Examples: R-P-2 = R-P-R-finish / W-P-3 = W-P-W-finish.
- 7.8 RC may replace a missing channel marker or Permanent Mark with a temporary mark (T). This mark will not display Flag M and no sound signals will be given which changes RRS 34.

7.9 Windward-Leeward Courses



8. COURSE MARKS

Marks designated as "Permanent" are white buoys with blue bands and a letter identifier.

- **B** Permanent Mark, about 1.1 NM from Channel Marker 1A on a bearing of 196 degrees (SSW).
- X Permanent Mark, about 1.1 NM from Channel Marker 1A on a bearing of 176 degrees (S).
- **R** Permanent Mark, about 235 yards from Channel Marker D3 on a bearing of 287 degrees (WNW).
- Y Permanent Mark, about 195 yards from Channel Marker 5 on a bearing of 157 degrees (SSE).
- C Permanent Mark, about 295 yards from Channel Marker D9 on a bearing of 285 degrees (WNW).
- **Z** Permanent Mark, about .6 NM from Channel Marker T4 on a bearing of 295 degrees (WNW).
- **D** Any one of the 3 Lake Norman Marine Commission Regulatory Buoys labeled "Vessels must be under way beyond this point" located about .8 NM east of Channel Marker T4 and about 300 yards west of the Interstate 77 causeway.
- **G** Goat Island, including Channel Marker 10.
- **P** The floating mark used as one end of the starting line.
- W Temporary Mark (orange tetrahedron) set by the RC to weather of the starting line.
- T Temporary Mark (yellow tetrahedron) set by the RC.

9. REPORTING TO THE COMMITTEE BOAT

- <u>9.1</u> Each competing boat must properly report to the CB prior to starting its first race of each day. Failure to do so shall result in no record of her start (DNS).
- 9.2 RC will raise Flag 3 when it is prepared for check in. Cross astern of the CB on starboard tack with mainsail hoisted and report your sail number. Flag 3 will be lowered one minute prior to the warning signal of the first class to start and be accompanied by one sound signal.

- 9.3 Boats may check in after Flag 3 has been lowered.
- 9.4 A boat should not abandon efforts to check in until acknowledgement by RC has distinctly been heard

10. THE START AND STARTING LINE

- 10.1 Races will be started in accordance with Rule 26. The class flag for the Spinnaker fleet will be Flag 1 and the Spinnaker fleet will be the first start. The class flag for the Non-Spinnaker fleet will be Flag 2 and the Non-Spinnaker fleet will be the second start. The class flag for the Cruiser fleet will be Flag 3 and the Cruiser fleet will be the third start.
- 10.2 The starting line will lie between a staff displaying an orange flag on the CB and a floating mark (P).
- 10.3 The location of the starting line will be as follows:

<u>LNYC</u> - In the vicinity of Channel Marker D7.

OYC & PYC - In the vicinity of the Shoal Marker (SM) about 0.4 NM from Channel Maker 2 on a bearing of 301 degrees (WNW).

<u>LNKC</u> – That of the host Club.

10.4 Boats whose warning signal has not been made shall avoid the starting area.

11. SHORTENED COURSE

RC may shorten a course by establishing a finish line between a CB and a course mark or channel marker and displaying the appropriate code flags with two (2) sound signals.

- 11.1 No course shall be shortened to less than the first posted course mark.
- 11.2 Shorten course for all fleets shall be displayed by Flag S.
- 11.3 Shortened course for the Spinnaker fleet only shall be displayed by Flag 1 over Flag S.
- 11.4 Shortened course for the Non-Spinnaker fleet only shall be displayed by Flag 2 over Flag S.
- 11.5 Shortened course for the Cruiser fleet only shall be displayed by Flag 3 over Flag S.

12. THE FINISH

<u>LNYC</u> - The finish line will lie between the mast or staff flying an orange flag on the CB and Channel Marker D7.

OYC & PYC - The finish line will lie between the mast or staff flying an orange flag on the CB and the floating mark used as one end of the starting line (P).

LNKC - That of the host Club.

13. ASSIGNED FINISH

One hour after the first boat in a division finishes, the RC may assign a finish place to each boat still racing in that division equal to one more than the number of boats in that division that finished, unless the race is abandoned. RC will attempt to notify boats still racing of the assigned finish or that the race is abandoned. This changes Rule A4.2.

14. PROTESTS

A protesting boat shall conform to Rule 61, with the following modifications:

- 14.1 Immediately upon finishing or withdrawing from the race during which the alleged infraction occurred, a protesting boat shall notify RC of intent to file a formal protest.
- <u>14.2</u> A written protest shall be submitted on a US Sailing Standard Protest Form, available at http://www.ussailing.org/race-officials/race-officers/materials-for-race-officers/.
- 14.3 LNKC and OYC Series protest must be lodged by properly completing the form which must be mailed to the Race Chairperson and postmarked no later than midnight of the next business day following the race being protested. Parties to the protests will be notified of the time and place of the protest hearings.
- 14.4 LNYC and PYC protests must be lodged within 30 minutes after the CB docks. The RC will sound a signal at the beginning of the 30-minute period. The Protest Committee will hear protests as soon as possible at the host Club.

15. SAFETY

- 15.1 A boat that retires shall notify the RC before leaving the racing area. Failure to do so may, at the discretion of RC, result in disqualification from the regatta.
- 15.2 Each boat will be equipped with safety gear as required by federal, state, and local regulations.
- 15.3 Rule 40 is changed. Flag Y will not be displayed.

16. CHANGES TO THE LSI

The following cannot be changed by any Notice of Race and/or Sailing Instructions:

LSI 2.1

LSI 2.2

LSI 2.4

LSI3

RRS 26 - STARTING RACES

Races shall be started by using the following signals. Times shall be taken from the visual signals; the absence of a sound signal shall be disregarded.

<u>Signal</u>	Flag and Sound	Minutes before starting signal
Warning	Class Flag; 1 sound	5*
Preparatory	P, I, Z, I with Z, or Black Flag; 1 soun	d 4
One-Minute Starting	Preparatory Flag removed; 1 long sour Class Flag removed; 1 sound	nd 1

^{*}Or as stated in the Sailing instructions

MARK COORDINATES (Date location last confirmed)

В	N 35 26 31.6 W 80 57 20.6	(3/09/2017)	X	N 35 26 28.1 W 80 56 52.4	(2/10/2017)
R	N 35 29 38.8 W 80 56 15.7	(3/09/2017)	Y	N 35 29 36.4 W 80 57 42.7	(2/10/2017)
C	N 35 31 45.5 W 80 54 04.9	(3/09/2017)	Z	N 35 30 49.9 W 80 53 37.2	(3/09/2017)

D 3 marks, numbered from Northernmost to Southernmost

D1 - N 35 30 44.0 D2 - N 35 30 39.9 D3 N 35 30 35.6 (3/09/2017) W 80 52 08.3 W 80 52 08.4 W 80 52 08.5

MARK DISTANCE CHART (in Nautical Miles)

D7 3.0 2.0 1A SM*

4.6	2.6	1.6	1.0	1.9	В							
1.5	3.7	4.4	5.0	4.4	6.0	С	_					
4.6	2.7	1.6	1.0	1.9	0.4	6.0	Х	_				
2.6	0.7	1.7	2.3	1.6	3.3	4.0	3.4	Υ	_			
1.1	3.1	3.8	4.4	3.8	5.4	1.3	5.4	3.4	Z	_		
1.5	0.7	1.6	2.2	1.5	3.2	3.0	3.2	1.1	2.4	R		
2.3	3.5	5.0	5.6	5.0	6.6	2.5	6.6	4.8	2.2	3.6	D**	
5.2	3.5	4.5	5.1	4.3	6.1	6.6	6.1	2.8	6.1	3.7	8.1	G***

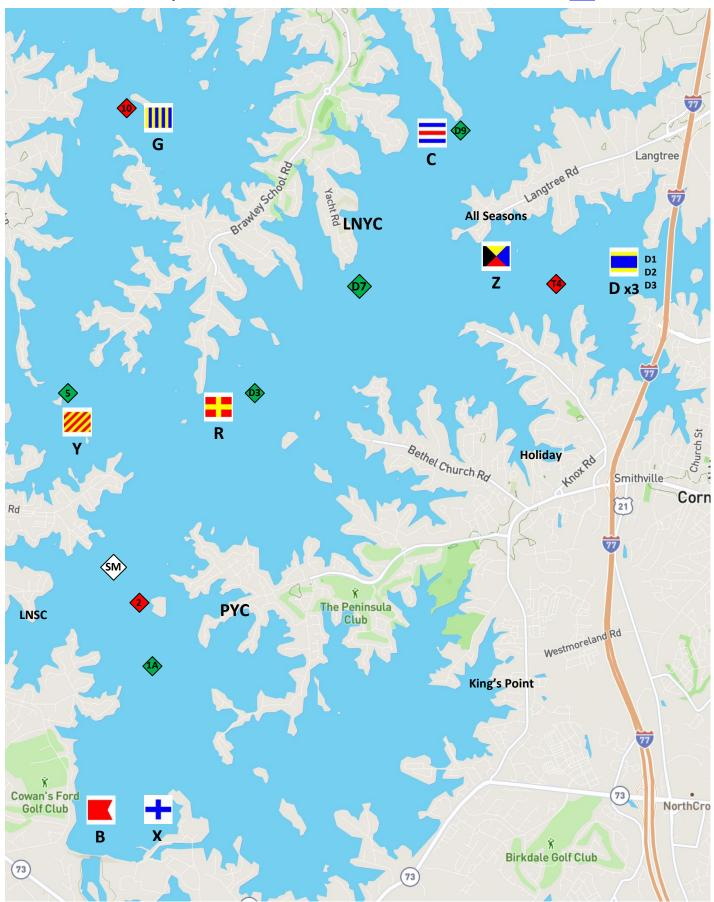
^{*} The Shoal Marker described in Section 10.3

^{**} Measured to the middle mark "D2"


^{***} Includes distance to round Goat Island

MARK MAP

Note: Only those channel markers referred to in the LSI are shown. See others here.



This is not a full representation ... See the current Racing Rules of Sailing (RRS)



Starting/finishing line flag

Race Committee Flag